### BETHLEHEM TOWNSHIP ACTIVE TRANSPORTATION PLAN

Steering Committee Meeting #1 January 23, 2023

- 1. Introductions
- 2. What is an active transportation plan?
- 3. Project Overview
- 4. WalkWorks Grant Requirements
- 5. Role of Steering Committee
- 6. Visioning Exercise
- 7. Mapping Exercise
- 8. Draft Active Transportation Toolbox
- 9. Next Steps

### WHAT IS AN ACTIVE TRANSPORTATION PLAN?

Human-powered transportation – walking, biking, and rolling

- Benefits
  - Safety
  - Public health
  - Congestion
  - Access and mobility
  - Local economy

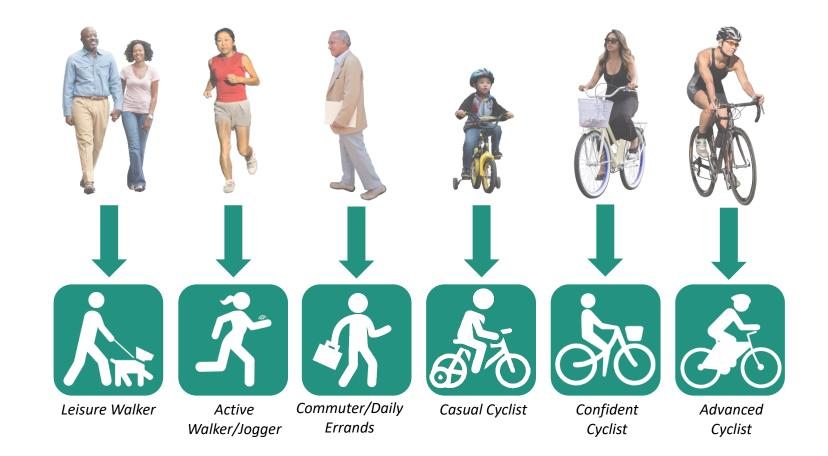








## WHO ARE WE PLANNING FOR?



# PROJECT OVERVIEW

Active Transportation Plan

### Cost and Funding: \$42,500

• WalkWorks Grant: \$27,500

### Timeline: ~9-months

• WalkWorks Deadline: September 29, 2023

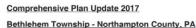
### WALKWORKS GRANT REQUIREMENTS

- Regular Progress Meetings
- Community Engagement
- Public Health Considerations
- Performance Measures
  - The number of potential linear miles\* of multi-use paths, sidewalks, bike lanes, and public transit routes connecting everyday destinations;
  - The number of potential connections of destinations,\* based on plans for the above; and
  - The number of potential new or enhanced sites,\* identified in the plan or policy, that will be connected by activity-friendly routes.

\*All grant recipients will be asked in future to share *actual* numbers of miles, connected destinations, enhanced sites as a result of implementing their plans and policies.

### PROJECT BACKGROUND

- Previous Plans & Ongoing Projects
  - Township Comprehensive Plan (2017) Update in coming years
  - Walk/Roll LV Active Transportation Plan (2020)
  - Bethlehem Township Ordinances
  - LANTA Lehigh Valley Enhanced Bus/BRT Study (2014)





Prepared by: The Bethlehem Township Comprehensive Plan Advisory Committee with the assistance of: With the assistance of: TCA Insue Comma Association, Inc. Time Planen (Landrage Architects

Final Draft: March 1, 2017 Adopted: April 17, 2017





LVPCLVTS

Adopted by Lehigh Valley Planning Commission: May 30, 2020 Adopted by Lehigh Valley Transportation Study: June 3, 2020

### SCOPE AND SCHEDULE

	Jan	Feb	Mar	Apr	May	Jun	Jul	Aug	Sep
Task 1 – Project Management									
Task 2 – Existing Conditions									
Task 3 – Active Transportation Network									
Task 4 – Active Transportation Infrastructure Improvements									
Task 5 – Policies and Programs									
Task 6 – Strategies for Implementation									
Task 7 – Public Participation									
Steering Committee Meetings (3)	+		+		+				
Partner Interviews									
Public Meetings/Outreach									
Online Map		0		0					
Commission Presentation									$\star$
Task 8 – Draft and Final Report									
Steering Committee and Staff Review									
Public Review									
Final Report									

#### **Steering Committee Meeting Dates** 1/23/23 3/27/23 5/22/23

### ROLE OF THE STEERING COMMITTEE

- Provide guidance, input, and insights to the consultant team throughout the planning process
  - Three Committee Meetings
  - Coordination between meetings will be conducted via email
- Review and provide comments on draft deliverables
- Act as a liaison and provide information sharing between your organization and the project team
- Assist with additional stakeholder and public involvement activities
  - Two Public Workshops

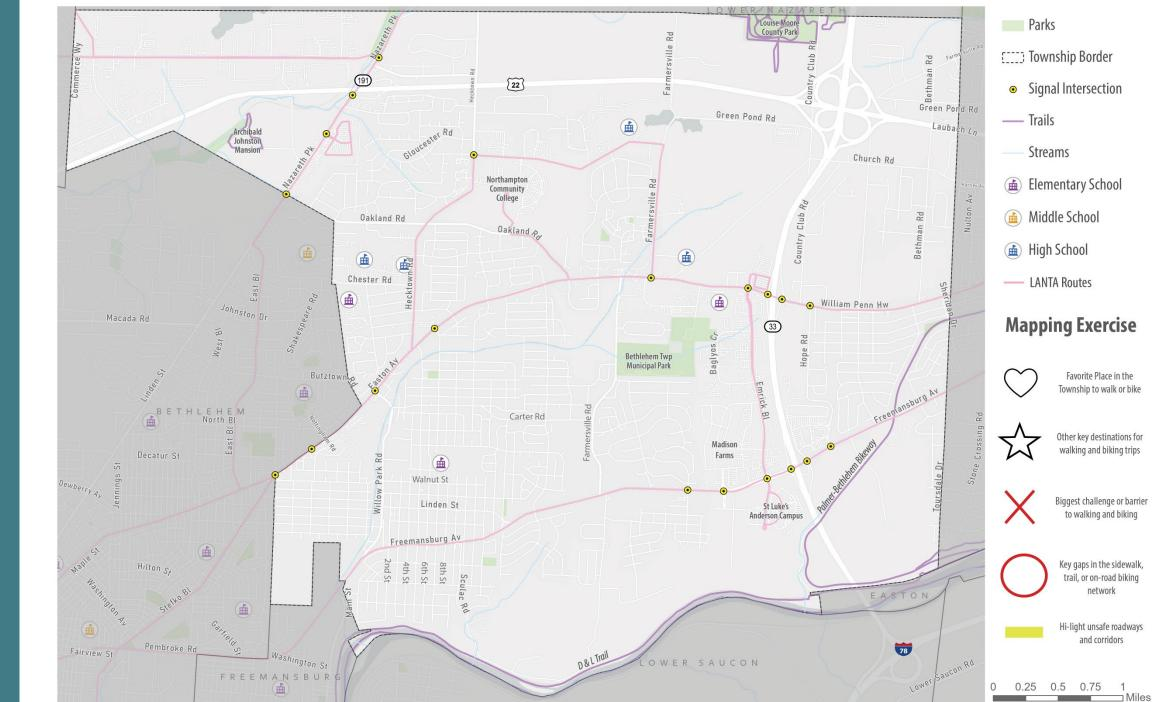
### VISIONING EXERCISE

### Quotations from the Future

What will people say about walking and biking in Bethlehem Township in the next five, ten, or twenty years if elements of this plan are implemented?

Samples:

- I felt safe and comfortable walking to Madison Farms to shop.
- I bought my house because my kids can safely bike to school.
- My family loves to bike to the D&L Canal on the weekend.



OVERVIEW MAP

### MAPPING EXERCISE - KEY ASSETS

# Favorite place in the township to walk or bike

# $\overset{}{\swarrow}$

Other key destinations (for walking and biking trips)

- o including regional connections/destinations
- o including destinations that may be outside of the township

### MAPPING EXERCISE - KEY ISSUES

# Biggest challenge or barrier to walking and biking

Key gaps in the sidewalk, trail, or on-road biking network o Other problem locations, such as intersections, crossing locations, or bridges





### What are your **top three** active transportation

related priorities for the township?

### WHAT IS A TRAIL?

### What to you imagine when you picture a "trail"?

Off-Road Bicycle and Pedestrian Facilities

### 

Ped, Bike, Other **Target Users** Ped Ped non-motorized users 10' + 5' + 5' + Width 8' (Permissible) Concrete (typically); Asphalt; Compacted Asphalt; Concrete; **Surface** Brick; Asphalt Stone; Concrete **Compacted Stone** 

Grass; Dirt; Other Natural surfaces; Steps and stairs

Ped

Varies

#### On-Road Bicycle and Pedestrian Facilities



**SEPARATION** 

LESS SEPARATION

#### **Bicycle Route**



#### Bicycle and Pedestrian Crossings

#### Marked Crosswalk



#### Decorative Crosswalk



#### Raised Crosswalk/ Intersection



#### Midblock Crossing



#### **Trail Crossing**



#### Median/Refuge Island



#### Flashing Warning Device



#### Curb Extension/Bulbout



Image sources: Chester County Planning Commission; McMahon

#### Enhancing Users' Experience

Landscaping/Green Infrastructure



Streetscape Amenities



#### Seating (Overlooks, Benches, View Areas)



#### **Public Art**



#### Lighting



#### Wayfinding and Interpretive Signage



Bicycle Parking/ Fix-it Stations



Image sources: Chester County Planning Commission; McMahon



- Partner Interviews (up to 5): February
- Field Visit: February
- Existing conditions analysis
- Develop draft vision and goals
- Develop active transportation toolbox
- Public Meeting #1 and Online Map: February 28<sup>th</sup>